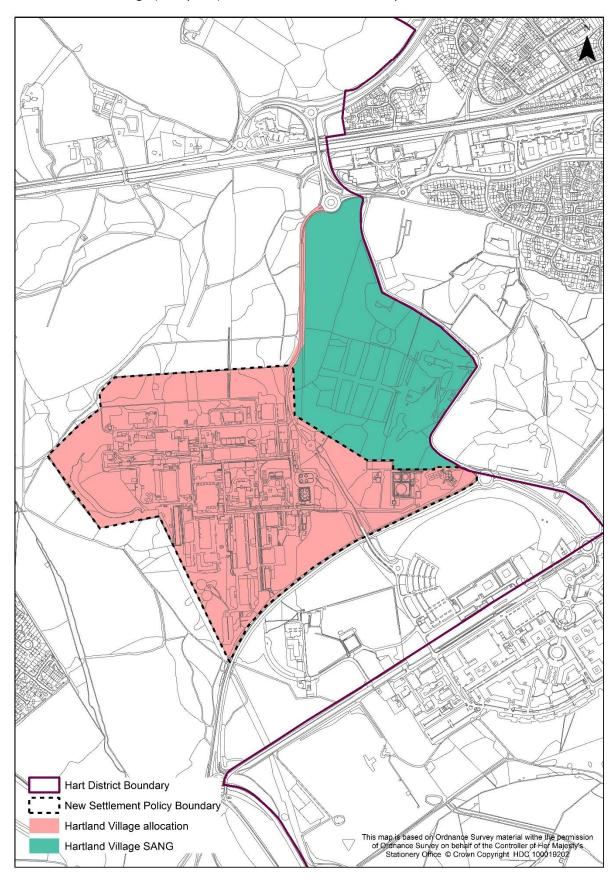
## **Further changes to the Policies Map**

This table below and subsequent maps are referred to by the Inspector at paragraph 8 of his report and is an extract from the 'Proposed Main Modifications to the Hart Local Plan Strategy and Sites Proposed Submission Version 2032' that were consulted on in July 2019. This document shows the further changes to the Policies Map Upon adoption of the Hart Local Plan 2032 which need to be incorporated into the updates to the adopted Policies Map shown at documents EXAM2 to EXAM45. The maps EXAM2 to EXAM45 are available at <a href="https://www.hart.gov.uk/local-plan-examination-library-2018">https://www.hart.gov.uk/local-plan-examination-library-2018</a>

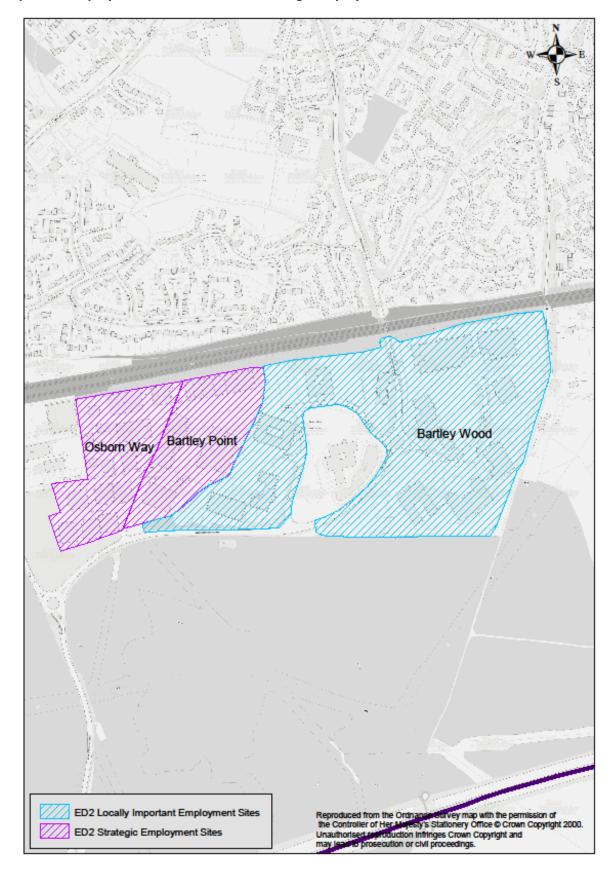
Mod No.	Map within CD2	Change proposed	Reason for modification
PM01	Policy SS2 Hartland Village	Add Hartland Village SANG	Clarification and certainty over the effectiveness of the allocation for a new village.
PM02	Policy SS3 Murrell Green/ Winchfield Area of Search	Do not show an area of search for a new settlement	Consequential change following deletion of Policy SS3 New Settlement at Murrell Green/Winchfield
PM03	Policy ED2 Safeguarding Employment Land and Premises: Strategic Employment Site - Bartley Wood, Bartley Point and Osborne Way, Hook	Define Bartley Wood as a Locally Important Employment Site rather than a Strategic Employment Site	Inspector recommendation
PM04	Policy ED2 Safeguarding Employment Land and Premises: Strategic Employment Site - Waterfront Business Park	Amend boundary of Waterfront Business Park Strategic Employment Site	Correction to exclude the hotel which is not within the 'B' use class.
PM05	Policy ED2 Safeguarding Employment Land and Premises: Locally Important Employment Site - Blackbushe Business Park	Amend boundary of Blackbushe Business Park–see page 87 below.	Correction to exclude the area of Yateley Country Park from the employment site boundary.

Mod No.	Map within CD2	Change proposed	Reason for modification
PM06	Policy ED2 Safeguarding Employment Land and Premises: Locally Important Employment Site - Eversley Storage	Amend boundary of Eversley Storage Locally Important Employment Site	To correct the site boundary in response to representation.
PM07	Policy ED2 Safeguarding Employment Land and Premises: Locally Important Employment Site – Optrex Business Park	Amend boundary of Optrex Business Park Locally Important Employment Site – see page 89 below	To reflect existing hardstanding and fenced area which is part of the employment site.
PM08	Map showing Gaps between settlements under Policy NBE2	Remove the map related to Policy NBE2 Gaps between settlements	Consequential change following deletion of Policy NBE2 Gaps between settlements
PM09	Policy I7 Phoenix Green Flood Alleviation Scheme	Amend boundary of the Phoenix Green Flood Alleviation Scheme	Update
PM10	Policy I8 Safeguarded land for education Page 71	Amend Policies Map regarding safeguarded land at Calthorpe Park School	Update / correction
PM11	n/a	Amend the Dogmersfield settlement boundary to encompass dwellings permitted in applications 17/00772/FUL and 17/01034/FUL	Correction to reflect completed and committed sites that presently lie outside but adjacent to the saved settlement boundary.
PM12	Odiham Settlement Policy Boundary	Amend Odiham Settlement Boundary to be consistent with that in the Odiham & North Warnborough Neighbourhood Plan	Update / correction to ensure consistency between the Neighbourhood Plan and the Local Plan.
PM13	n/a	Add Green Infrastructure network to Policies map	Clarification and effectiveness of Policy GI2 Green Infrastructure
PM14	n/a	Add Open Spaces to Policies map	Clarification and effectiveness of Policy I4 Open space, sport and recreation

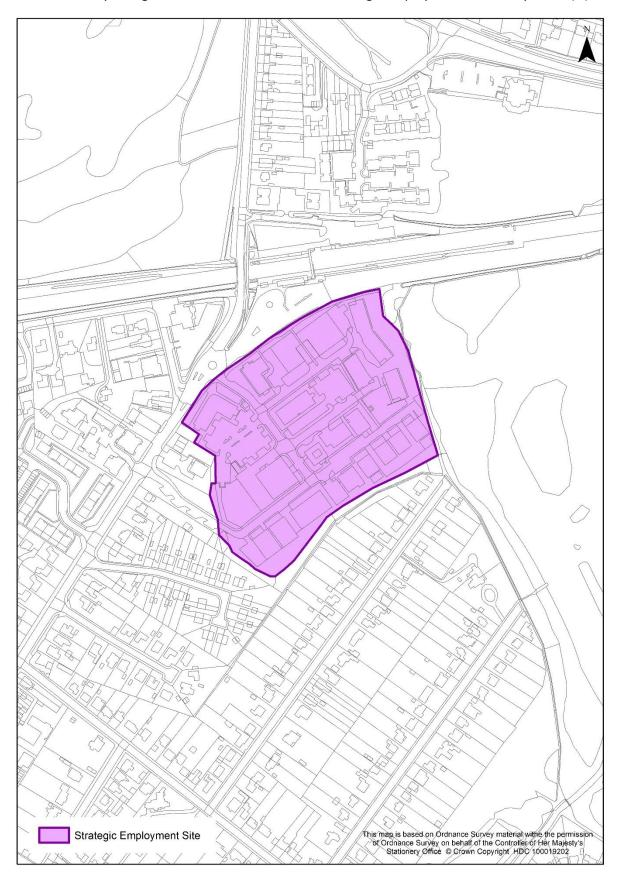
PM01: Hartland Village (Policy SS2) - Amendment to Policies Map to allocate SANG



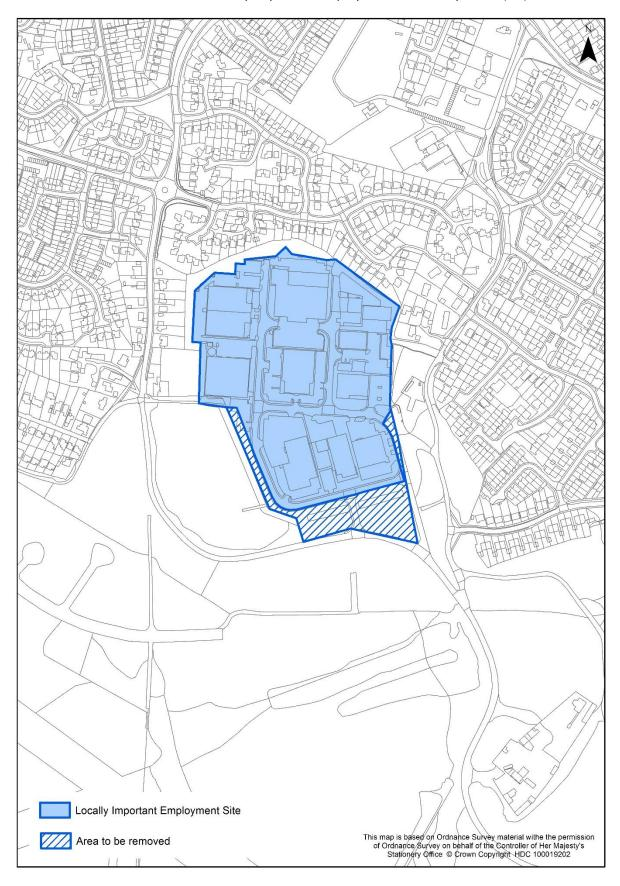
PM03: Policy ED2 Safeguarded Employment Land – Re-designate Bartley Wood as a Locally Important Employment Site rather than a Strategic Employment Site



PM04: Boundary change to Waterfront Business Park Strategic Employment Site, Policy ED2 1 (vi)



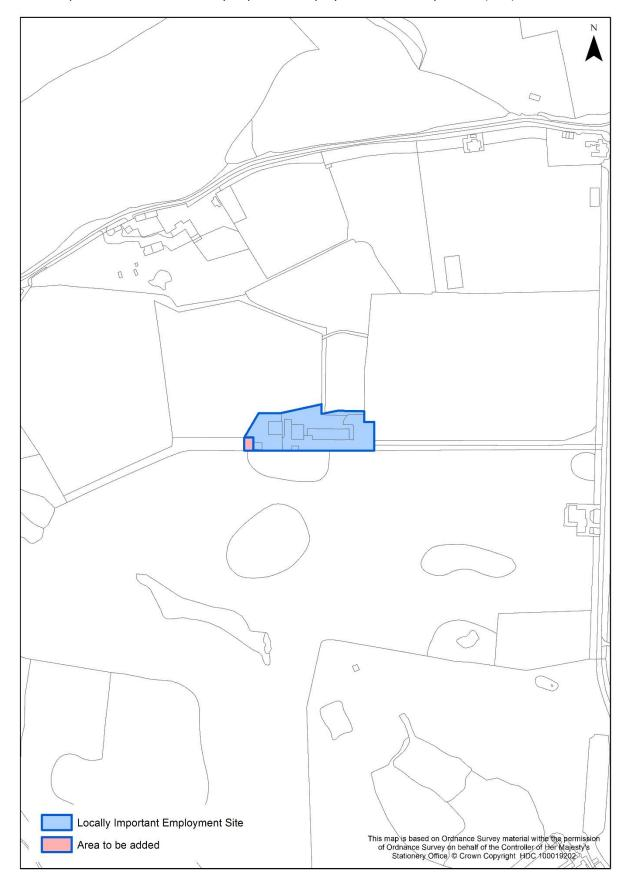
PM05: Blackbushe Business Park Locally Important Employment Site, Policy ED2 2 (viii)



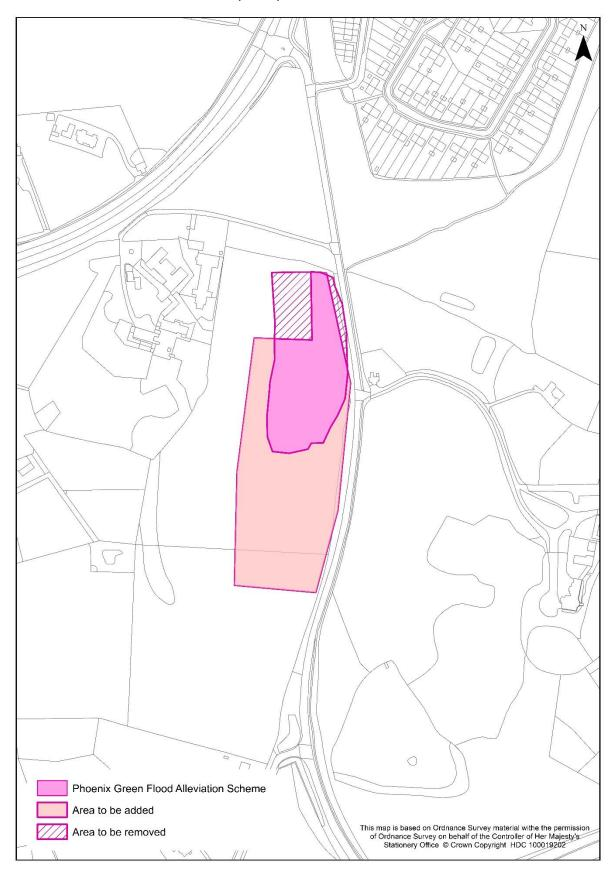
**PM06:** Eversley Storage Locally Important Employment Site, Policy ED2 2. (x)



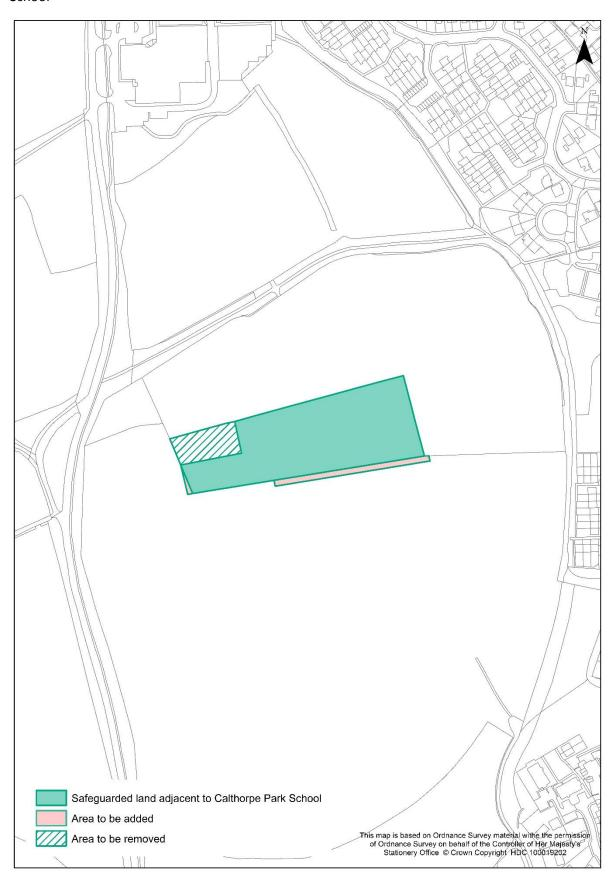
PM07: Optrex Business Park Locally Important Employment Site, Policy ED2 2. (xviii)



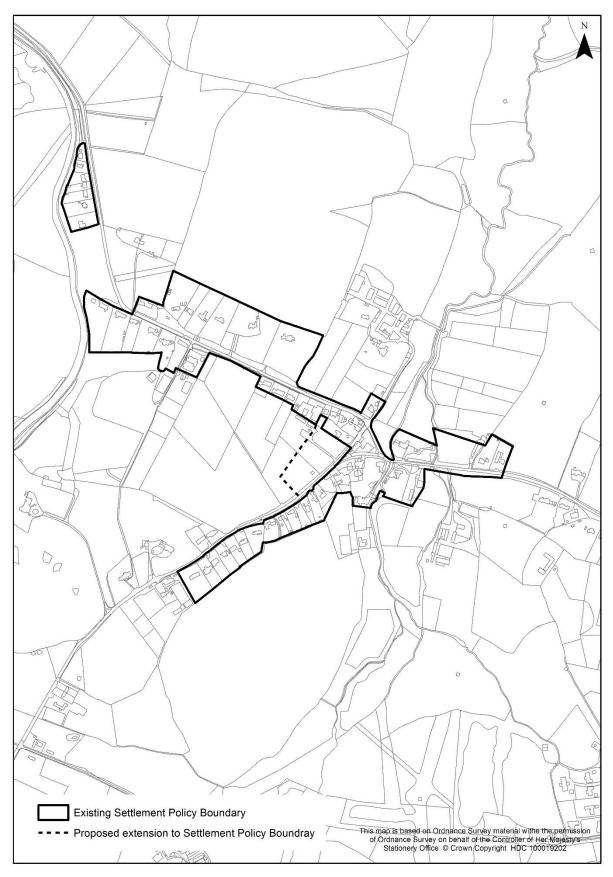
PM09: Modification to area covered by Policy I7 Phoenix Green Flood Alleviation



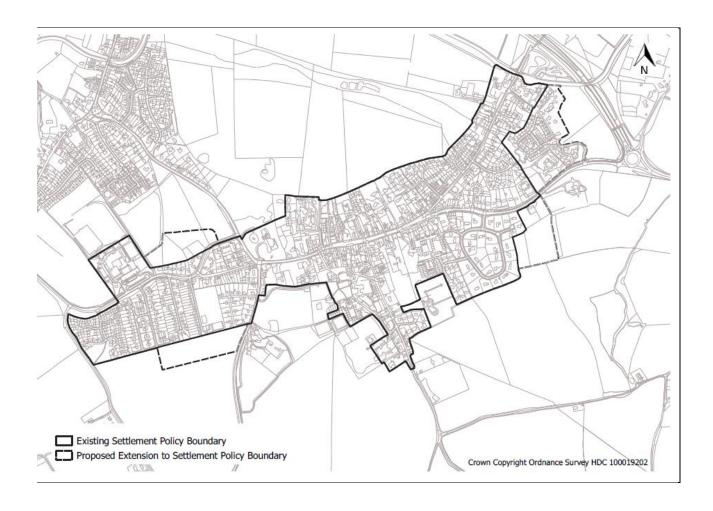
**PM10:** Modification to the area covered by Policy I8 Safeguarded land adjacent to Calthorpe Park School



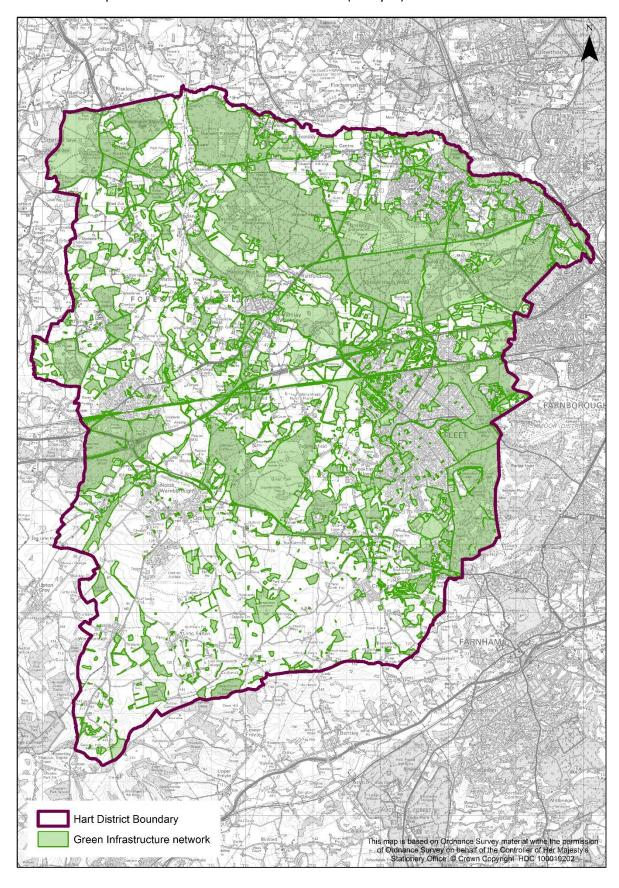
**PM11:** Dogmersfield Settlement Policy Boundary, modification to encompass Church Lane and Schoolfield Corner developments



**PM12: Odiham Settlement Policy Boundary** – change to ensure consistency with Odiham & North Warnborough Neighbourhood Plan



PM13: New map to show Green Infrastructure network (Policy I2)



PM14: New map to show Open Space (Policy I4)

